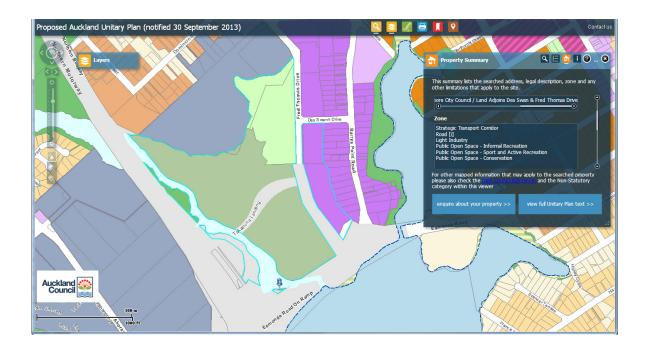
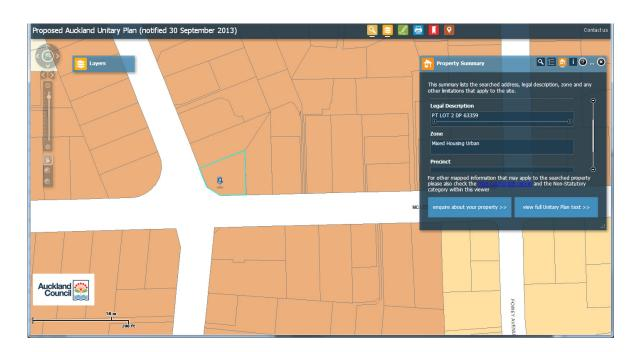


Subject Site (if applicable)	RA 37 Fred Thomas Drive Takapuna 0622
Legal Description (if applicable)	Pt Lot 5 DP 117066, Secs 2-3 SO 396080, Pt Bed Waitemata Harbour SO 396080 - North Shore City Council / Land Adjoins Des Swan & Fred Thomas Drive
Description of change	Rezone from Light Industry Zone to Mixed Use Zone.





Subject Site (if applicable)	1/104 McLeod Road Te Atatu South
Legal Description (if applicable)	PT LOT 2 DP 63359
Description of change	Rezone from Mixed Housing Suburban to Neighbourhood Centre.



### Attachment:660 Solan Drive Indicative Road



## Legend

Indicative roads

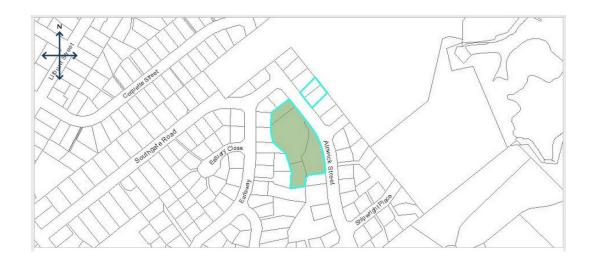


Subject Site (if applicable)	Lot 1 DP 25246, Puhoi Road Puhoi 0873
Legal Description (if applicable)	Lot 1 DP 25246 (3.6675HA), Lot 2 DP 25246 (0.5053HA), Pt Allot 36 Puhoi Village SO 47417 (0.0632HA), Pt Allot 36 Puhoi Village SO 47417 (0.0253HA)
Description of change	Rezone from Public Open Space Conservation to Public Open Space Sport and Active Recreation



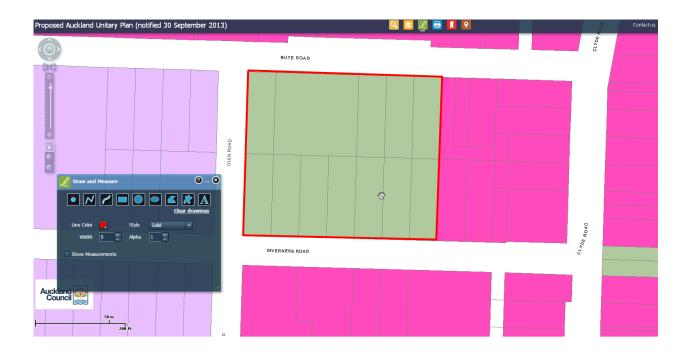


Subject Site (if applicable)	63 Alnwick Street, Warkworth
Legal Description (if applicable)	Lot 1 DP 389328
Description of change	Rezone to Single House Zone.



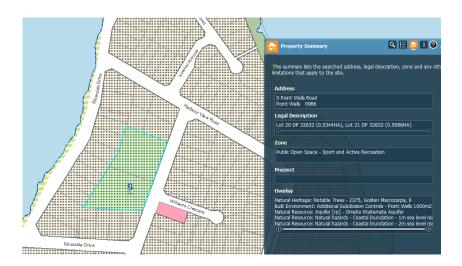


Subject Site (if	Browns Bay Village
applicable)	
Description of change	Rezone village as shown in red from 'Public Open Space Informal
	Recreation' to 'Public Open Space Community'.



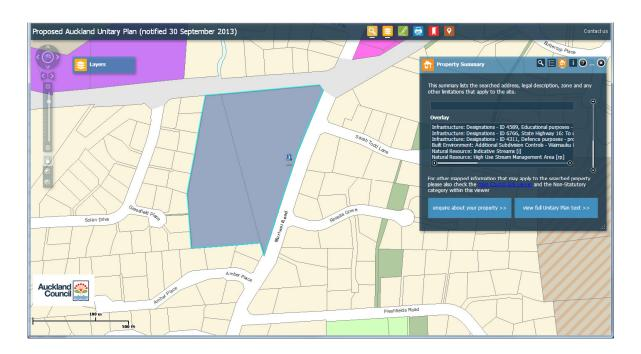


Subject Site (if applicable)	5 Point Wells Road, Point Wells
Legal Description (if applicable)	Lot 20 DP 32632 (0.5344HA), Lot 21 DP 32632 (0.5086HA)
Description of change	Remove Additional Subdivision Control overlay.



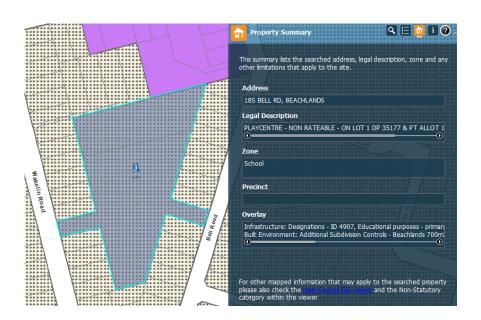


Subject Site (if applicable)	12 Muriwai Road Waimauku 0812
Legal Description (if applicable)	Pt Waikoukou Blk 2B ML 10143 (2.1474HA), Pt Lot 4 DP 11516 (1.7973HA)
Description of change	Remove Additional Subdivision Control Overlay.



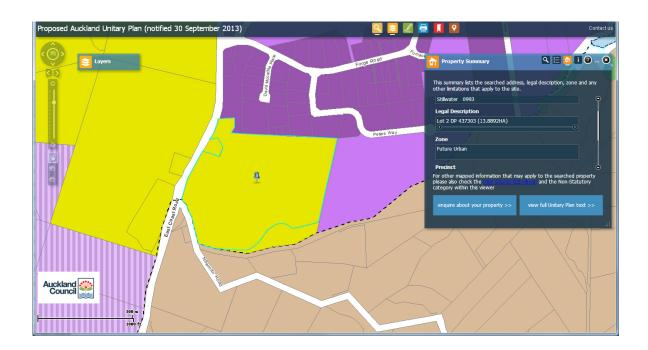


Subject Site (if applicable)	185 Bell Road, Beachlands
Description of change	Remove 'Additional Subdivision Controls' overlay from school.





Subject Site (if applicable)	2163 East Coast Road, Stillwater. The Memorial Park.
Legal Description (if applicable)	Lot 2 DP 437303
Description of change	Rezone from Future Urban Zone to Special Purpose Cemetery Zone





Subject Site (if applicable)	72-74 Bayview Road, Bayview
Legal Description (if applicable)	Lot 3 DP 79494, Lot 2 DP 79494
Description of change	Rezone from Mixed Housing Suburban to Public Open Space – Community.



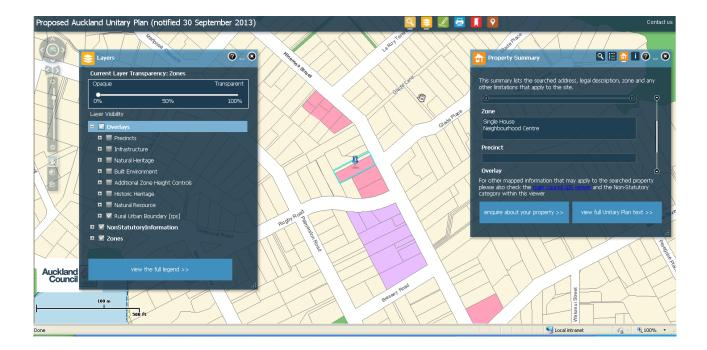


Subject Site (if applicable)	134 Birkdale Road Birkdale
Legal Description (if applicable)	Lot 1 DP 43563
Description of change	Rezone from Mixed Housing Suburban to Public Open Space – Community.



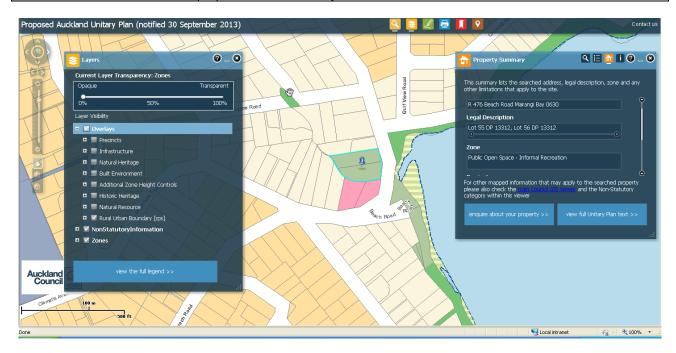


Subject Site (if applicable)	110-112 Hinemoa Street Birkenhead
Legal Description (if applicable)	Lot 13 Blk I DP 804, Pt Lot 12 Blk I DP 804
Description of change	Rezone from Single House and Neighbourhood Centre to Public Open Space – Community.



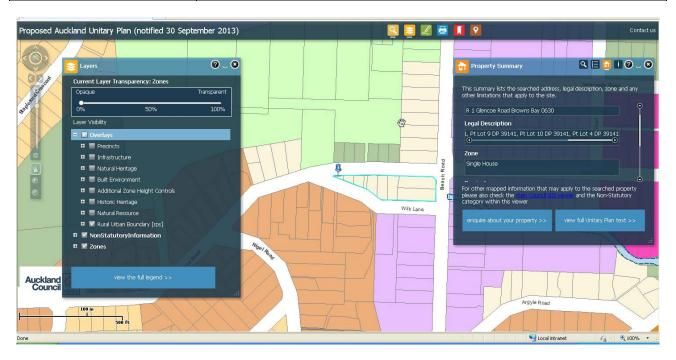


Subject Site (if applicable)	R 476 Beach Road Mairangi Bay
Legal Description (if applicable)	Lot 55 DP 13312, Lot 56 DP 13312
Description of change	Rezone from Public Open Space - Informal Recreation to Public Open Space - Community.



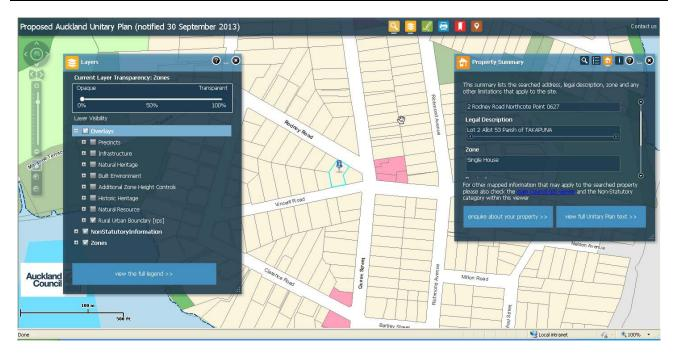


Subject Site (if applicable)	1 Glencoe Road Browns Bay
Legal Description (if applicable)	Lot 16 Blk V DP 10801, Pt Lot 15 Blk V DP 10801, Pt Lot 5 DP 39141, Pt Lot 6 DP 39141, Pt Lot 7 DP 39141, Pt Lot 8 DP 39141, Pt Lot 9 DP 39141, Pt Lot 10 DP 39141, Pt Lot 4 DP 39141
Description of change	Rezone from Single House to Public Open Space – Community.



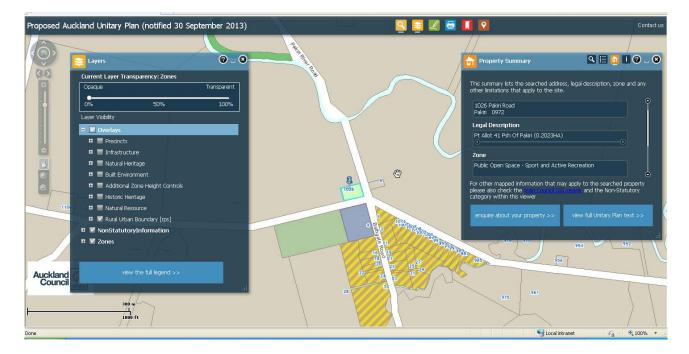


Subject Site (if applicable)	2 Rodney Road Northcote Point
Legal Description (if applicable)	Lot 2 Allot 53 Parish of TAKAPUNA
Description of change	Rezone from Single House to Public Open Space – Community.





Subject Site (if applicable)	1026 Pakiri Road, Pakiri
Legal Description (if applicable)	Pt Allot 41 Psh Of Pakiri
Description of change	Rezone from Public Open Space - Sport and Active Recreation to Public Open Space – Community.



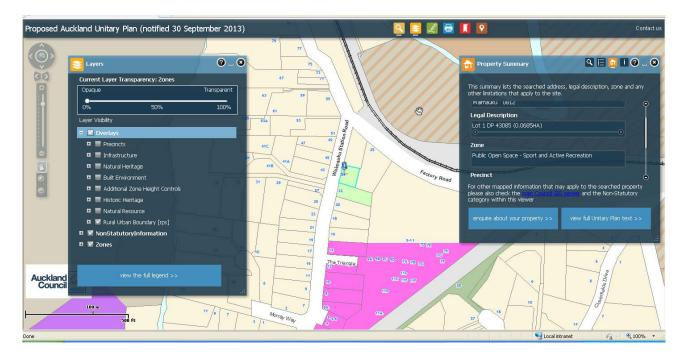


Subject Site (if applicable)	Lot 1 DP 187337, Shoesmith Street, Warkworth
Legal Description (if applicable)	Lot 1 DP 187337
Description of change	Rezone from Public Open Space - Sport and Active Recreation to Public Open Space – Community.





Subject Site (if applicable)	24 Waimauku Station Road, Waimauku
Legal Description (if applicable)	Lot 1 DP 43085
Description of change	Rezone from Public Open Space - Sport and Active Recreation to Public Open Space - Community.



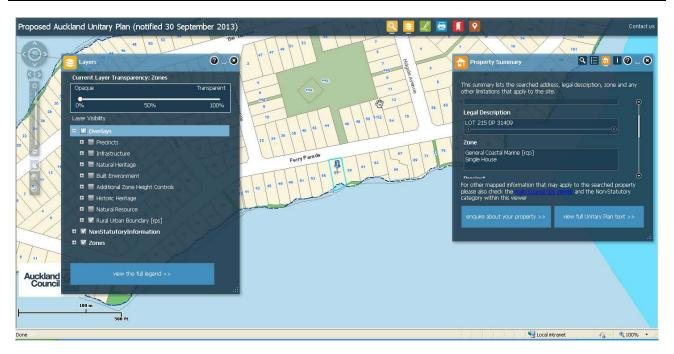


Subject Site (if applicable)	439 Waitoki Road, Wainui
Legal Description (if applicable)	Pt Allot 309 Psh Of Pukeatua SO 887
Description of change	Rezone from Public Open Space - Sport and Active Recreation to Public Open Space – Community.



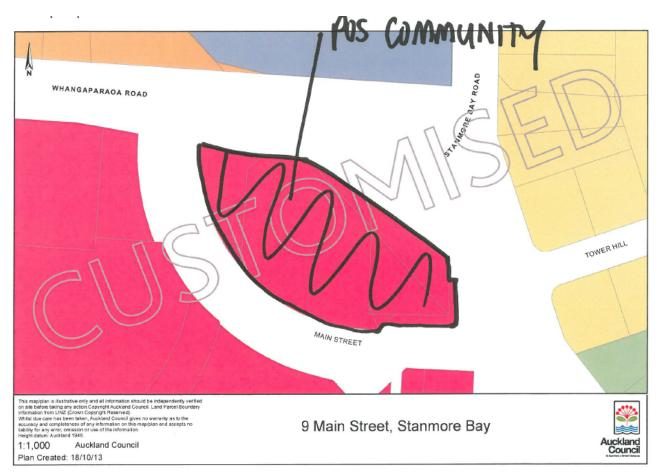


Subject Site (if applicable)	57 Ferry Parade, Herald Island
Legal Description (if	LOT 215 DP 31409
applicable)	
Description of change	Rezone from Single House to Public Open Space – Community.



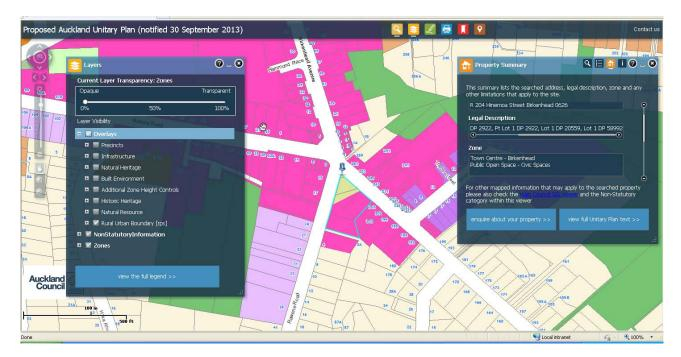


Subject Site (if applicable)	9 Main Street, Stanmore Bay
Legal Description (if applicable)	Pt Lot 91 DP 21728 (0.3117HA), Pt Lot 1 DP 36995 (0.0222HA), Sec 3 SO 312325 (0.0032HA), Lot 1 DP 109677 (0.0002HA) Sec 1 SO 312325. Lot 1 DP 202013 (0.0653HA), Lot 2 DP 202013 (0.0615HA), Lot 2 DP 109677 (0.0034HA), Allot 716 Psh Of Waiwera SO 58681 (0.0167HA)
Description of change	Rezone from Town Centre – Whangaparaoa to Public Open Space – Community.





Subject Site (if	204 Hinemoa Street Birkenhead
applicable)	
Legal Description (if	Pt Lot 1 DP 2922, Lot 34 DP 2922, Pt Lot 1 DP 2922, Lot 1 DP
applicable)	20559, Lot 1 DP 58992
Description of change	Rezone from Town Centre – Birkenhead and Public Open Space -
	Civic Spaces to Public Open Space – Community.





Subject Site (if applicable)	1 Mayfield Road Glenfield
Legal Description (if applicable)	Pt Allot 466 Parish of TAKAPUNA
Description of change	Rezone from Mixed Housing Urban to Public Open Space – Community.



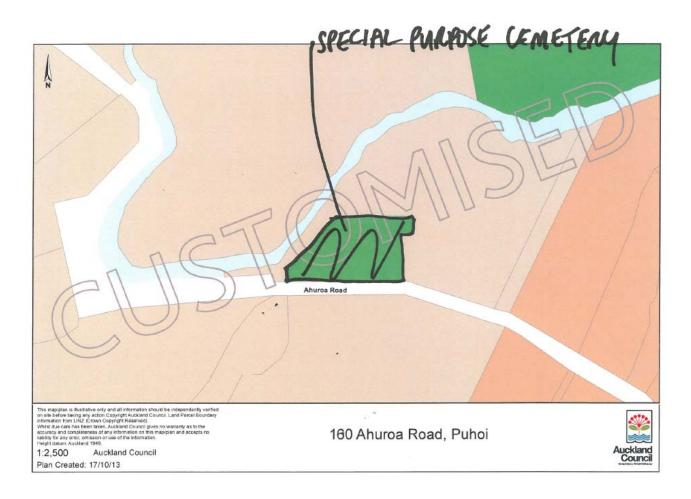


Subject Site (if applicable)	11 Inverness Road Browns Bay
Legal Description (if applicable)	Lot 40 BLK II D P 10801. Lot 1 DP 79149. Lot 44 BLK II D P 10801. Lot 45 BLK II DP 10801. Lot 46 BLK II DP 10801. Lot 9 BLK II DP 10801. Lot 10 Blk II DP 10801. Lot 11 BLK II D P 10801. Lot 12 BLK II D P 10801. Lot 13 BLK II DP 10801. Lot 14 BLK II DP 10801. Lots 15 BLK II D P 10801.
Description of change	Rezone from Public Open Space - Informal Recreation to Public Open
	Space – Community.





Subject Site (if applicable)	160 Ahuroa Road, Puhio
Legal Description (if applicable)	Section 1 SO 433751
Description of change	Rezone from Public Open Space – Conservation to Special Purpose – Cemetery





Subject Site (if applicable)	64 Omana Avenue, Shelly Beach
Legal Description (if applicable)	Lot 54 DP 344735
Description of change	Rezone from Rural and Coastal settlement to Public Open Space - Conservation



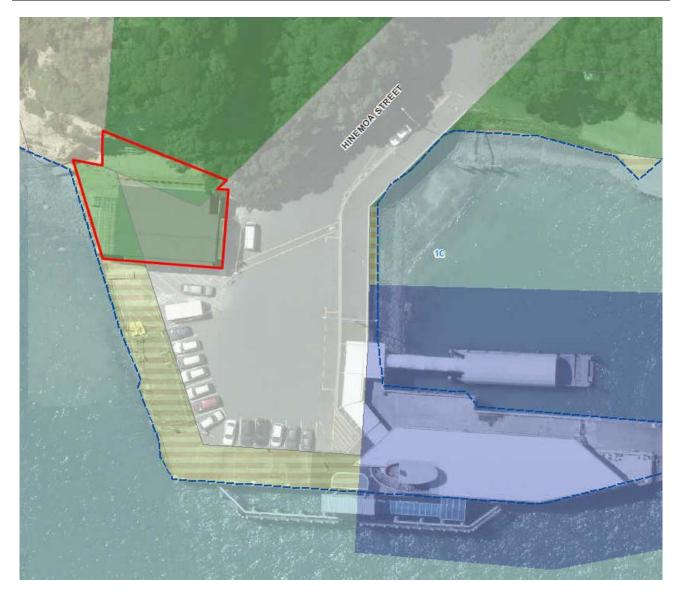


Subject Site (if applicable)	41A Beresford Street Bayswater and 41 Beresford Street Takapuna
Legal Description (if applicable)	Lot 3 DP 191545 and Lot 2 DP 191545
Description of change	Rezone from Single House to Public Open Space - Conservation



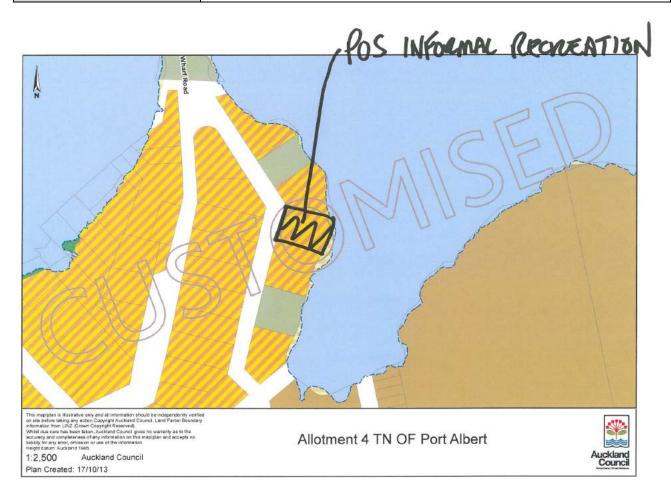


Subject Site (if	1 Hinemoa Street Birkenhead
applicable)	
Legal Description (if	Part of: Allot 659 Parish of TAKAPUNA, Allot 673 Parish of
applicable)	TAKAPUNA, Lot 1 DP 174053, Allot 658 Parish of TAKAPUNA, Lot
	14A DP 788
Description of change	Rezone from Public Open Space – Conservation to Public Open
_	Space - Informal Recreation





Subject Site (if	Wharf Rd, Port Albert
applicable)	
Legal Description (if	Pt Allot 28 SO 8029, Wharf Road
applicable)	Port Albert
Description of change	Rezone from Rural and Coastal settlement to Public Open Space -
	Informal Recreation





Subject Site (if applicable)	80 School Road, Wellsford
Legal Description (if applicable)	Allot SW119 Psh Of Oruawharo SO 19862
Description of change	Rezone from Public Open Space - Conservation to Special Purpose – Cemetery





Subject Site (if	483 Leigh Road, Whangateau
applicable)	
Legal Description (if	Allot 156C Psh Of Omaha SO 6463
applicable)	
Description of change	Rezone from Public Open Space - Conservation to Special Purpose -
	Cemetery



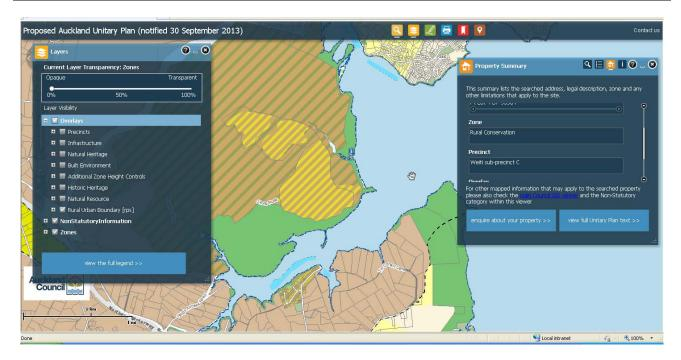


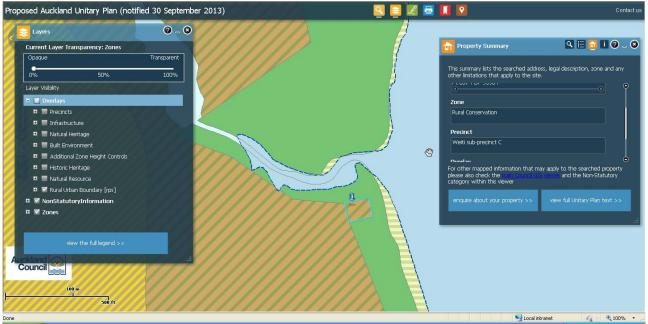
Subject Site (if applicable)	193 Kyle Road Greenhithe
Legal Description (if applicable)	Lot 201 DP 332574
Description of change	Rezone from Public Open Space - Informal Recreation to Public Open Space - Conservation





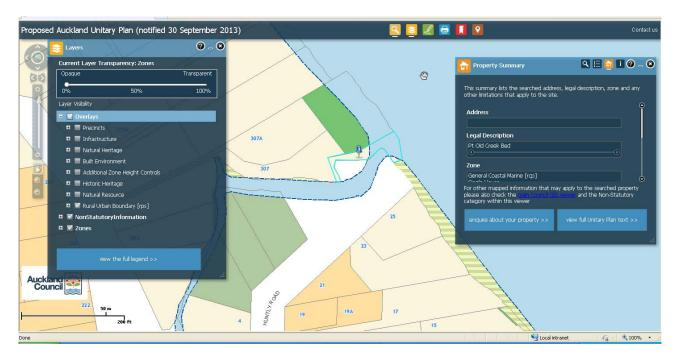
Subject Site (if applicable)	Dacre Historic Reserve, Dacre Point, Okura
Legal Description (if applicable)	Pt Lot 4 DP 95984
Description of change	Rezone from Rural Conservation to Public Open Space - Conservation







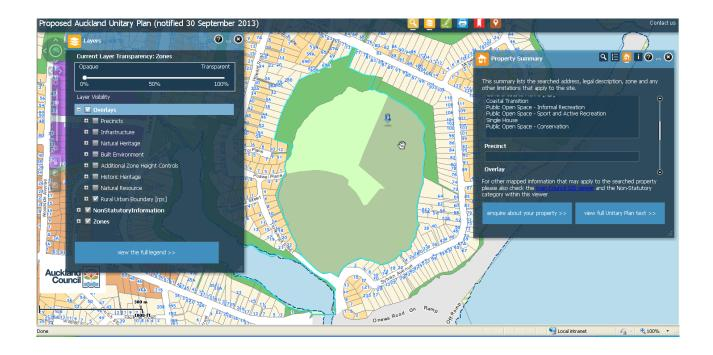
Subject Site (if applicable)	Opposite Huntly Rd, Campbells Bay, NSCC
Legal Description (if applicable)	Pt Old Creek Bed
Description of change	Rezone from Single House to Public Open Space - Conservation





Subject Site (if applicable)	Onepoto Domain
Legal Description (if applicable)	Parts of: Lot 1 DP 113616, Lot 3 DP 113616, Lot 4 DP 113616, Lot 3 DP 79324, Pt Lot 74 DP 21248, Lot 51 DP 38481, Pt Lot 3 DP 4430, Lot 1 DP 36867, Pt Harbour BED SO 67077, Pt Allot 30 Parish of TAKAPUNA
Description of change	Rezone from Public Open Space - Informal Recreation and Public Open Space - Sport and Active Recreation to Public Open Space - Conservation

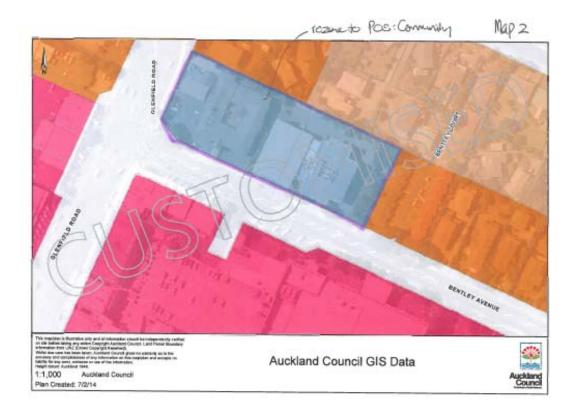






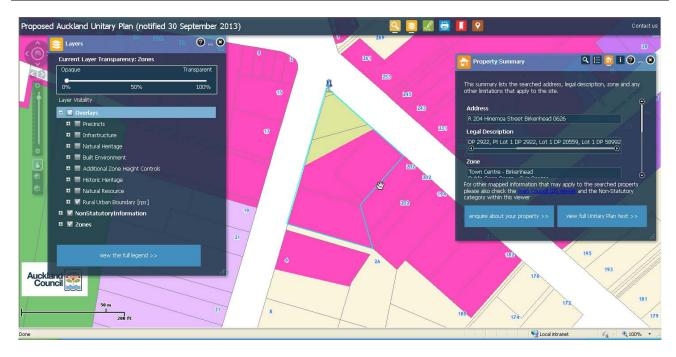
Subject Site (if applicable)	411 Glenfield Road Glenfield and 88-94 Bentley Avenue Glenfield
Legal Description (if	Pts Lot 1 DP 49045, Pt Lot 7 DP 665, Parts Lots 2,3, Pt Lots 4,5 DP
applicable)	49045
Description of change	Rezone from School to Public Open Space - Community







Subject Site (if applicable)	204 Hinemoa Street Birkenhead
Legal Description (if applicable)	Pt Lot 1 DP 2922, Lot 34 DP 2922, Pt Lot 1 DP 2922, Lot 1 DP 20559, Lot 1 DP 58992
Description of change	Rezone from Town Centre - Birkenhead to Public Open Space -
	Community but retail the Public Open Space - Civic Spaces at front of library







Subject Site (if applicable)	5 Ernie Mays Street Northcote
Legal Description (if	Allot 652 Parish of TAKAPUNA, Lot 1 DP 92328, Lot 5 DP 92328,
applicable)	Allot 653 Parish of TAKAPUNA, Lot 2 DP 92328
Description of change	Rezone from Town Centre - Northcote to Public Open Space -
	Community





Subject Site (if applicable)	2 Rodney Road Northcote Point
Legal Description (if applicable)	Lot 2 Allot 53 Parish of TAKAPUNA
Description of change	Rezone from Single House to Public Open Space - Community

